APPENDICES

Appendix 1. Cariboo Forest Region: Identified Wildlife by forest district

The following tables indicate the ecosections within which Identified Wildlife occur. Ecosections are the smallest units in the regional ecological classification system developed by the Ministry of Environment, Lands and Parks. Ecosections represent areas with minor physiographic and climatic variation. A map of the ecosections in each forest district is provided.

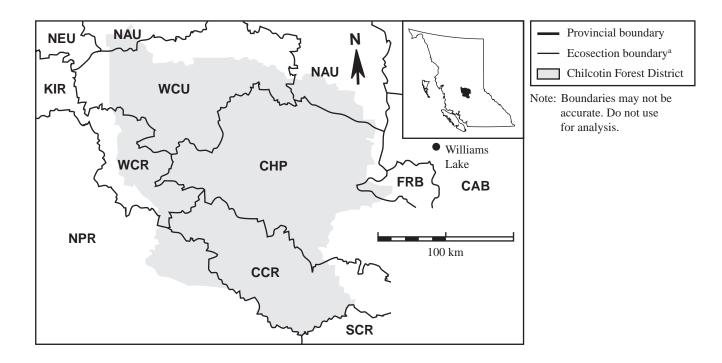
Demarchi, D.A. 1996. Ecoregions of British Columbia – fourth approximation. Ministry of Environment, Lands and Parks, Wildlife Branch, Victoria, B.C.

Code	Ecosections
BOV	Bowron Valley
CAB	Cariboo Basin
CAM	Cariboo Mountains
CAP	Cariboo Plateau
CCR	Central Chilcotin Ranges
CHP	Chilcotin Plateau
FRB	Fraser River Basin
NAU	Nazko Upland
NPR	Northern Pacific Ranges
NTU	Northern Thompson Upland
PAR	Pavillion Ranges
QUH	Quesnel Highland
QUL	Quesnel Lowland
THB	Thompson Basin
WCU	Western Chilcotin Upland

Cariboo Forest Region - Chilcotin Forest District

			Ec	osection	ıs ^a		
Common name	NPR	CCR	WCR	СНР	FRB	NAU	WCU
Fish							
Bull trout	х	Х	Х	Х	Х	Х	Х
Reptiles							
Rubber boa					Х		
Birds							
American white pelican				Х	Х	Х	Х
American bittern				Х		Х	
Northern goshawk ssp. atricapillus	х	Х	Х	Х	Х	Х	Х
Prairie falcon				Х	Х		
Sandhill crane			Х	Х		Х	Х
Long-billed curlew				Х	Х		
Mammals							
Fisher	х	Х	Х	Х	Х	Х	Х
Grizzly bear	х	Х	Х	Х		Х	Х
Mountain goat	x	Х	Х				Х
Bighorn sheep ssp. californiana		X					Х

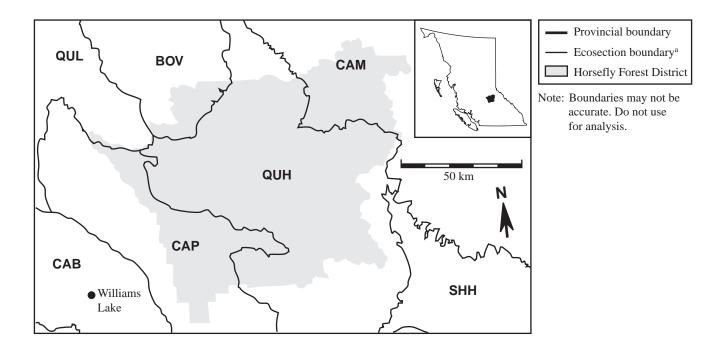
^a Ecosection codes are defined on page 121.



Cariboo Forest Region – Horsefly Forest District

	Ecosections ^a						
Common name	CAP	BOV	CAM	QUH			
Fish							
Bull trout	X	X	X	Х			
Birds							
American bittern	X	Х		Х			
Northern goshawk ssp. atricapillus	X	X	X	Х			
Prairie falcon	X						
Sandhill crane	X	Х	X	Х			
Bobolink	X			X			
Mammals							
Fisher	X	Х	Х	Х			
Grizzly bear	X	х	x	Х			
Mountain goat			X	Х			

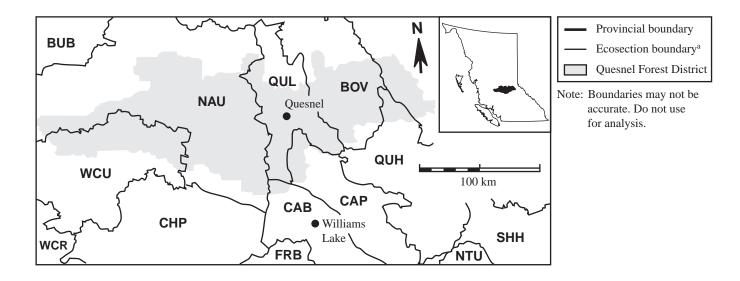
^a Ecosection codes are defined on page 121.



Cariboo Forest Region – Quesnel Forest District

	Ecosections ^a							
Common name	CAB	CAP	NAU	WCU	QUL	BOV	CAM	QUH
Fish								
Bull trout	х	х	Х	Х	Х	Х	Х	х
Birds								
American white pelican	Х		Х	Х				
American bittern	Х	Х	Х		Х	Х	Х	х
Northern goshawk ssp. atricapillus	Х	Х	Х	Х	Х	Х	Х	х
Sandhill crane	х	Х	Х	Х	Х	Х	Х	Х
Long-billed curlew	Х							
Bobolink	х				Х			
Mammals								
Fisher	х	х	Х	Х	Х	Х	Х	х
Grizzly bear		х	х	х	х	Х	Х	х
Mountain goat							Х	Х

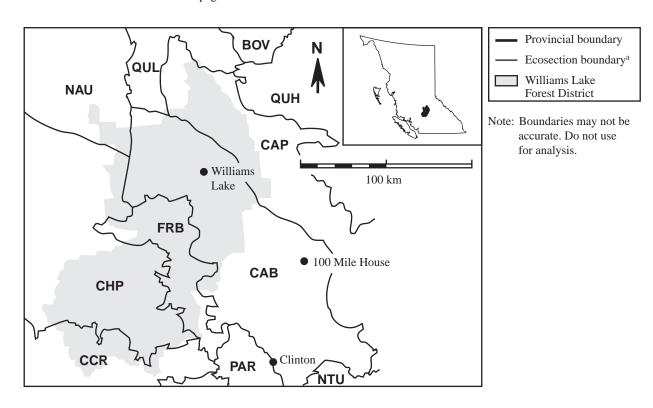
^a Ecosection codes are defined on page 121.



Cariboo Forest Region – Williams Lake Forest District

			Ecosec	tions ^a		
Common name	CCR	САВ	CAP	СНР	FRB	NAU
Fish						
Bull trout	X	X	X	х	Х	Х
Reptiles						
Rubber boa		x		Х	Х	
Gopher snake ssp. deserticola					Х	
Birds						
Western grebe		x				
American white pelican		x		Х	Х	Х
American bittern		X	x	x	Х	
Northern goshawk ssp. atricapillus	x	x	x	Х	Х	Х
Prairie falcon		x	x	Х	Х	
Sandhill crane		X	x	x	Х	Х
Long-billed curlew		X		x	Х	
Lewis's woodpecker					Х	
Brewer's sparrow ssp. breweri					Х	
Bobolink		X	x			
Mammals						
Fisher	x	x	x	Х	Х	х
Grizzly bear	x		x	Х		х
Bighorn sheep ssp. <i>californiana</i>	X	X		Х	Х	

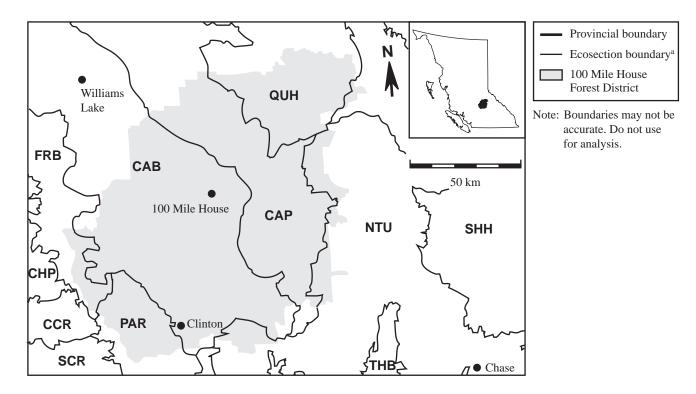
^a Ecosection codes are defined on page 121.



Cariboo Forest Region – 100 Mile House Forest District

			Ecosec	tions ^a		
Common name	CAB	CAP	FRB	QUH	PAR	NTU
Fish						
Bull trout	x	x	x	Х	Х	Х
Reptiles						
Rubber boa	X		X		Х	Х
Birds						
American bittern	X	X				Х
Northern goshawk ssp. atricapillus	X	X	X	Х	Х	Х
Prairie falcon	X	X	X		Х	Х
Sandhill crane	X	Х				
Long-billed curlew	X		X			
Lewis's woodpecker			X			
Brewer's sparrow ssp. breweri			X		Х	
Bobolink	X	X	X			
Mammals						
Fisher	X	X	X	Х	Х	Х
Grizzly bear		X		Х	Х	Х
Mountain goat				Х		
Bighorn sheep ssp. californiana			X		Х	Х

^a Ecosection codes are defined on page 121.



Appendix 2. Kamloops Forest Region: Identified Wildlife by forest district

The following tables indicate the ecosections within which Identified Wildlife occur. Ecosections are the smallest units in the regional ecological classification system developed by the Ministry of Environment, Lands and Parks. Ecosections represent areas with minor physiographic and climatic variation. A map of the ecosections in each forest district is provided.

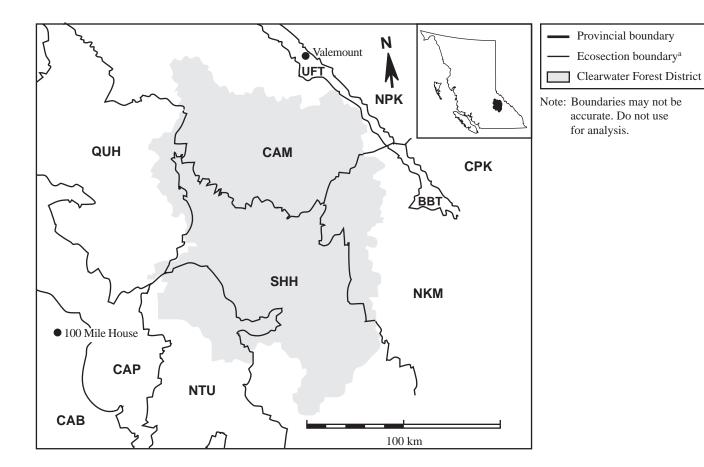
Demarchi, D.A. 1996. Ecoregions of British Columbia – fourth approximation. Ministry of Environment, Lands and Parks, Wildlife Branch, Victoria, B.C.

Code	Ecosections
CAB	Cariboo Basin
CAP	Cariboo Plateau
CAM	Cariboo Mountains
CCM	Central Columbia Mountains
CCR	Central Chilcotin Ranges
HOR	Hozameen Range
LPR	Leeward Pacific Ranges
NKM	Northern Kootenay Mountains
NOB	Northern Okanagan Basin
NOH	Northern Okanagan Highlands
NTU	Northern Thompson Upland
OKR	Okanagan Ranges
PAR	Pavillion Ranges
SCR	Southern Chilcotin Ranges
SFH	Selkirk Foothills
SHH	Shuswap Highland
SOB	Southern Okanogan Basin
SOH	Southern Okanogan Highland
STU	Southern Thompson Upland
THB	Thompson Basin

Kamloops Forest Region – Clearwater Forest District

	Ecosections ^a						
Common name	CAM	NKM	SHH	NTU			
Fish							
Bull trout	X	Х	X	x			
Birds							
American bittern	X	Х	X	x			
Northern goshawk ssp. atricapillus	X	Х	X	x			
Long-billed curlew			X	x			
Lewis's woodpecker				X			
Mammals							
Fisher	X	X	X	x			
Grizzly bear	X	Х	X	x			
Mountain goat	X	Х		x			

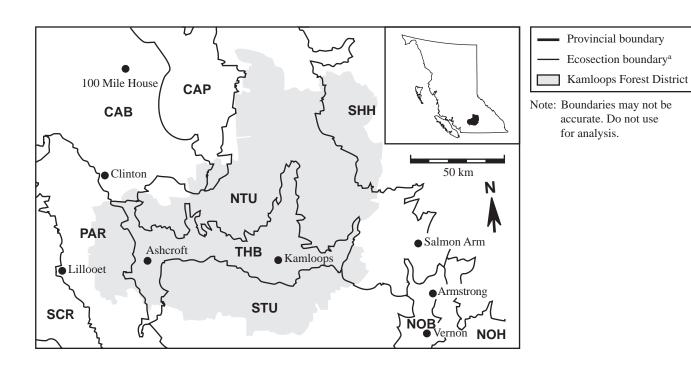
^a Ecosection codes are defined on page 127.



Kamloops Forest Region – Kamloops Forest District

	Ecosections ^a							
Common name	CAB	CAP	SHH	PAR	NTU	STU	ТНВ	
Fish								
Bull trout	х	Х	Х	Х	Х	Х	Х	
Reptiles								
Rubber boa			Х	Х	Х	Х	Х	
Racer				Х	Х	Х	Х	
Gopher snake ssp. deserticola				Х		Х	Х	
Birds								
American bittern	х	Х			Х			
Trumpeter swan							Х	
Northern goshawk ssp. atricapillus	х	Х	Х	Х	Х	Х	Х	
Prairie falcon	х			Х	Х	Х	Х	
Sandhill crane	х	Х	Х		Х		Х	
Long-billed curlew	х				Х	Х	Х	
Lewis's woodpecker					Х	Х	Х	
Brewer's sparrow ssp. breweri							Х	
Bobolink			Х				Х	
Mammals								
Fisher	х	Х	Х	Х	Х			
Grizzly bear		Х	Х	Х	Х			
Mountain goat			Х		Х			
Bighorn sheep ssp. californiana							Х	

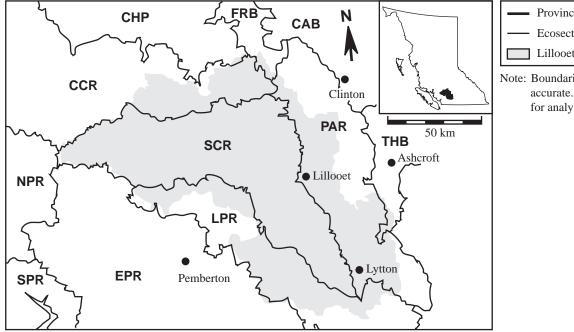
^a Ecosection codes are defined on page 127.



Kamloops Forest Region – Lillooet Forest District

	Ecosections ^a						
Common name	CCR	FRB	LPR	PAR	SCR	ТНВ	
Fish							
Bull trout	X	X	X	Х	Х	Х	
Amphibians							
Tailed frog			X		Х		
Reptiles							
Rubber boa		X	X	Χ	Х	Х	
Racer			x	Х	Х	Х	
Gopher snake ssp. deserticola			X	X	Χ	Х	
Birds							
American bittern		X		Х			
Northern goshawk							
ssp. atricapillus	X	X	X	X	Χ	Х	
Prairie falcon	X	x	x	Χ	Χ	Х	
Long-billed curlew		X		x		Х	
Lewis's woodpecker		X		X		Х	
Brewer's sparrow ssp. breweri		X		Х		Х	
Mammals							
Mountain beaver			X	Х			
Fisher	X	X	X	X	Χ		
Grizzly bear	X		Χ	Х	Х		
Mountain goat	X		Χ		Х		
Bighorn sheep ssp. californiana	X			Х	Х	Х	

Ecosection codes are defined on page 127.



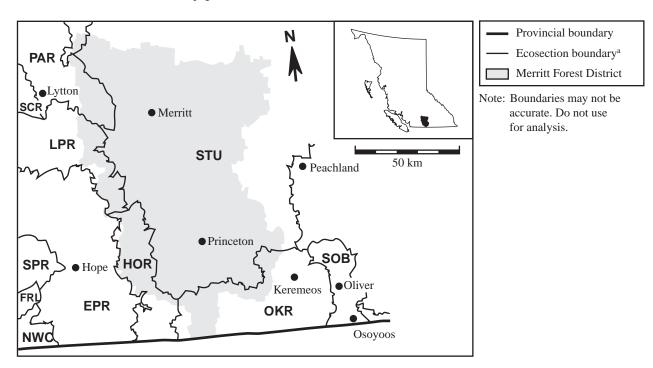
Provincial boundary Ecosection boundary^a Lillooet Forest District

Note: Boundaries may not be accurate. Do not use for analysis.

Kamloops Forest Region – Merritt Forest District

		Ecosections ^a							
Common name	LPR	PAR	HOR	OKR	STU				
Fish									
Bull trout	X	X	X		Х				
Amphibians									
Tailed frog	X	X	X	X	Х				
Reptiles									
Rubber boa	Χ	X	X	X	Х				
Racer	Χ	X		X	Х				
Gopher snake ssp. deserticola		X		X	Х				
Birds									
American bittern				X	Х				
Northern goshawk									
ssp. <i>atricapillus</i>	Χ	X	X	X	Х				
Ferruginous hawk				X	Х				
Prairie falcon		X		X	Х				
Long-billed curlew				X	Х				
Lewis's woodpecker				X	Х				
White-headed woodpecker				X	Х				
Yellow-breasted chat				X					
Bobolink					Х				
Mammals									
Mountain beaver ssp. rainieri	Χ		X	X	Х				
Fisher	Х	X		Х					
Grizzly bear	Х	X							
Mountain goat	Х	X			Х				
Bighorn sheep ssp. californiana				х	Х				

^a Ecosection codes are defined on page 127.

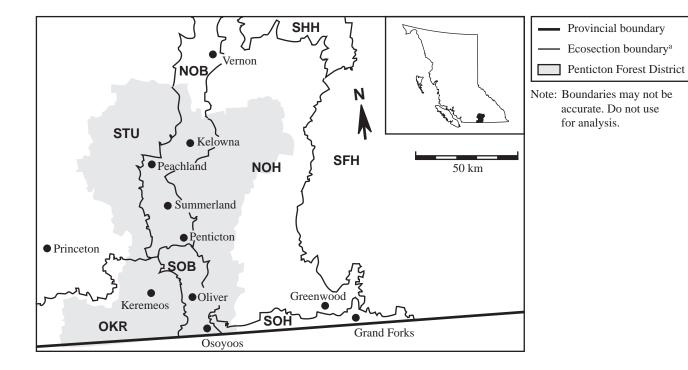


Kamloops Forest Region – Penticton Forest District

Common name						
	SOB	SOH	OKR	NOB	NOH	STU
Fish						
Bull trout						Х
Reptiles						
Rubber boa	X	х	X	Х	Х	Х
Racer	X	х	X	Х	Х	Х
Night snake	x	x	x	Х		Х
Gopher snake ssp. deserticola	X	х	X	Х	Х	Х
Birds						
American bittern	X	х	X	Х	Х	Х
Northern goshawk ssp. atricapillus	X	X	X	Х	Х	Х
Ferruginous hawk	X	х	X	Х		Х
Prairie falcon	X	х	X	Х	Х	Х
Long-billed curlew	X	Х	X	Х	Х	Х
Lewis's woodpecker	X	х	X	Х	Х	Х
White-headed woodpecker	X	X		х		
Sage thrasher	X		X			
Yellow-breasted chat	X	X	X	х		
Brewer's sparrow ssp. breweri	x		Χ	Х		
Grasshopper sparrow	x		Χ	Х		Х
Bobolink	x	X	x	x	Х	

^a Ecosection codes are defined on page 127.

(continued)



Kamloops Forest Region – Penticton Forest District (continued)

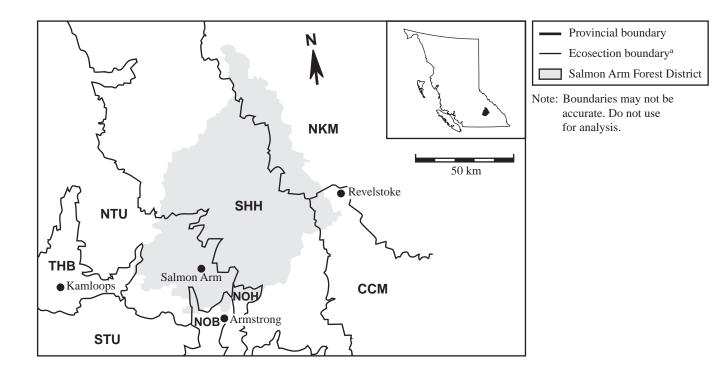
Common name	Ecosections ^a						
	SOB	SOH	OKR	NOB	NOH	STU	
Mammals							
Fisher		X	x		Х		
Mountain goat			x	Х	Х	Х	
Bighorn sheep ssp. californiana	Х		X	x	Х	Х	
Plant communities							
Ponderosa pine-black							
cottonwood-Nootka rose-poison ivy	Х		x	Х	Х		
Water birch-red-osier dogwood		x	X	x			

^a Ecosection codes are defined on page 127.

Kamloops Forest Region – Salmon Arm Forest District

Common name	Ecosections ^a						
	ССМ	NKM	SHH	NOB	NOH	NTU	
Fish							
Bull trout	x	X	x	Х	Х	Х	
Reptiles							
Rubber boa			X	Х	Х	Х	
Racer				Х		Х	
Gopher snake ssp. deserticola				х		Х	
Birds							
Western grebe						Х	
American bittern			X	Х	Х	Х	
Northern goshawk ssp. atricapillus	X	X	X	Х	Х	Х	
Sandhill crane			X				
Long-billed curlew				Х	Х	Х	
Lewis's woodpecker				Х	Х	Х	
Bobolink			X	Х		Х	
Mammals							
Fisher	X	X	X		Х	Х	
Grizzly bear	x	X	Χ		Х		
Mountain goat	x	X	Χ		Х		
Bighorn sheep ssp. californiana						Х	

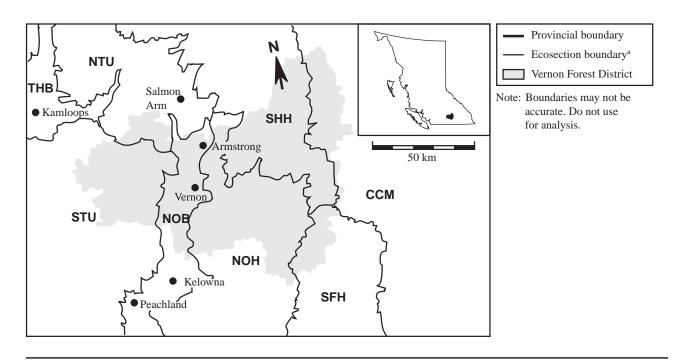
^a Ecosection codes are defined on page 127.



Kamloops Forest Region – Vernon Forest District

Common name	Ecosections ^a							
	ССМ	SHH	SFH	NOB	NOH	NTU	STU	
Fish								
Bull trout	X	Х						
Reptiles								
Rubber boa		Х	Х	Х	Х	Х	Х	
Racer				Х	Х	Х	Х	
Gopher snake ssp. deserticola				Х	Х	Х	Х	
Birds								
Western grebe				Х				
American bittern		Х	Х	Х	Х	Х	Х	
Northern goshawk								
ssp. <i>atricapillus</i>	Х	Х	Х	Х	Х	Х	Х	
Prairie falcon				Х	Х	Х	Х	
Sandhill crane		Х						
Long-billed curlew		Х		Х	Х	Х	Х	
Lewis's woodpecker				Х	Х	Х	Х	
Yellow-breasted chat				Х				
Grasshopper sparrow				Х			Х	
Bobolink		Х	Х	Х	Х	Х	Х	
Mammals								
Fisher	Х	Х	Х		Х	Х		
Grizzly bear	Х	Х	Х		Х			
Mountain goat	Х	Х	Х					
Bighorn sheep ssp. californiana				Х			Х	
Plant communities								
Ponderosa pine-black cottonwood-								
Nootka rose-poison ivy				Х	Х			

^a Ecosection codes are defined on page 127.



Appendix 3. Nelson Forest Region: Identified Wildlife by forest district

The following tables indicate the ecosections within which Identified Wildlife occur. Ecosections are the smallest units in the regional ecological classification system developed by the Ministry of Environment, Lands and Parks. Ecosections represent areas with minor physiographic and climatic variation. A map of the ecosections in each forest district is provided.

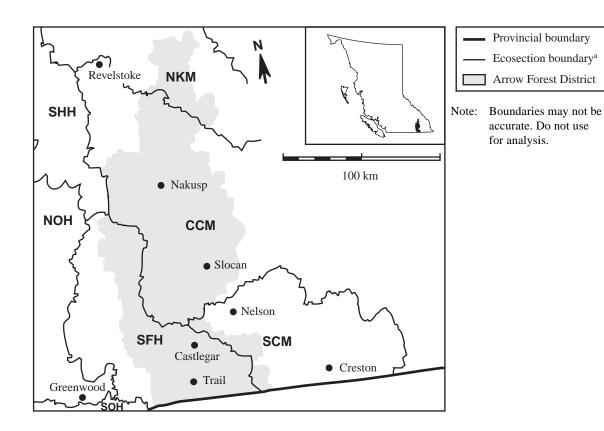
Demarchi, D.A. 1996. Ecoregions of British Columbia – fourth approximation. Ministry of Environment, Lands and Parks, Wildlife Branch, Victoria, B.C.

Code	Ecosections
BBT	Big Bend Trench
BRR	Border Ranges
CCM	Central Columbia Mountains
COC	Crown of the Continent
CPK	Central Park Ranges
EKT	East Kootenay Trench
EPM	Eastern Purcell Mountains
MCR	McGillivray Range
NKM	Northern Kootenay Mountains
NOH	Northern Okanagan Highlands
SCM	Southern Columbia Mountains
SFH	Selkirk Foothills
SOH	Southern Okanogan Highland
SPK	Southern Park Ranges

Nelson Forest Region – Arrow Forest District

Common name	Ecosections ^a						
	ССМ	NKM	SCM	SFH			
Fish							
Bull trout	X	Х	X				
Reptiles							
Rubber boa	X		X	Х			
Birds							
American bittern			X				
Northern goshawk ssp. atricapillus	X	Х	X	Х			
Prairie falcon			X	Х			
Lewis's woodpecker			X	Х			
Bobolink	X		X				
Mammals							
Fisher	X	Х	X	Х			
Grizzly bear	X	Х	X	Х			
Mountain goat	X	Х	X	Х			
Bighorn sheep ssp. canadensis			X	Х			

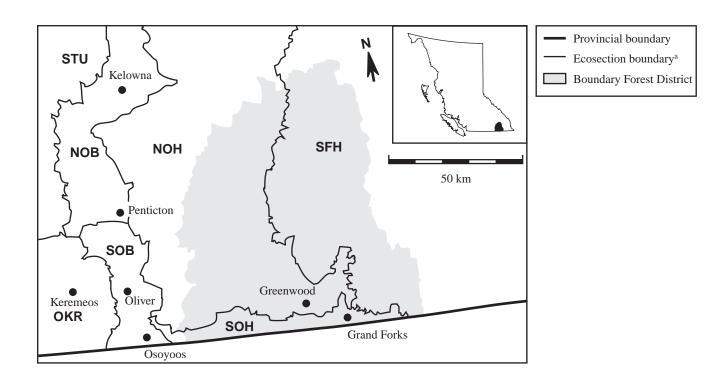
^a Ecosection codes are defined on page 136.



Nelson Forest Region – Boundary Forest District

Common name	SFH	SOH	NOH
Reptiles			
Rubber boa	Χ	Χ	х
Racer		Χ	
Gopher snake ssp. deserticola		Χ	
Birds			
American bittern	X	Χ	
Northern goshawk ssp. atricapillus	X	Χ	Х
Ferruginous hawk		Χ	
Prairie falcon	X	Χ	х
Long-billed curlew		Χ	
Lewis's woodpecker	X	Χ	Х
White-headed woodpecker		Χ	
Bobolink	X		
Mammals			
Fisher	X	Χ	Х
Grizzly bear	X		X
Mountain goat	X		Х
Bighorn sheep ssp. californiana		Х	
Plant communities			
Ponderosa pine-black			
cottonwood-snowberry		Х	x

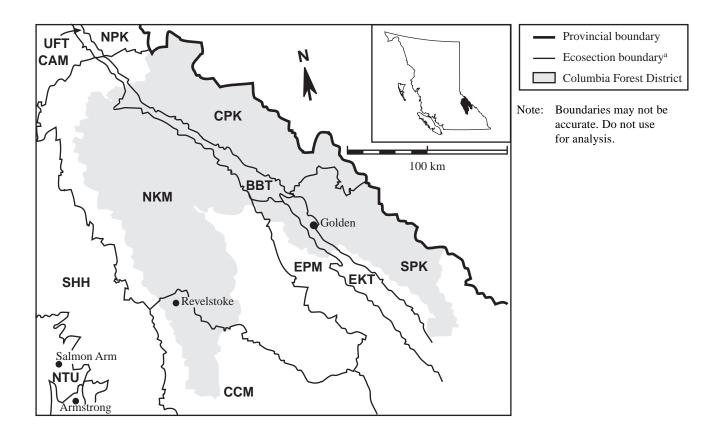
^a Ecosection codes are defined on page 136.



Nelson Forest Region – Columbia Forest District

		Ecosections ^a							
Common name	EPM	NKM	ввт	EKT	СРК	SPK	ССМ		
Fish									
Bull trout	x	Х	Х	Х	Х	Х	Х		
Birds									
American bittern	x	Х	Х	Х	Х	Х			
Northern goshawk ssp. atricapillus	x	Х	Х	Х	Х	Х	х		
Long-billed curlew				Х					
Mammals									
Fisher	x	Х	Х				Х		
Grizzly bear	x	Х	Х	Х	Х	Х	Х		
Mountain goat	x	Х			Х	Х	Х		
Bighorn sheep ssp. canadensis						x			

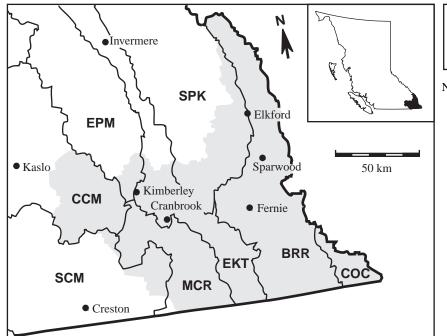
^a Ecosection codes are defined on page 136.



Nelson Forest Region – Cranbrook Forest District

Common name	Ecosections ^a							
	ССМ	EPM	MCR	SCM	BRR	coc	EKT	SPK
Fish								
Bull trout	Х	X	Х	Х	Х	Х	Х	х
Amphibians								
Tailed frog					Х			
Reptiles								
Rubber boa			Х				Х	
Birds								
American bittern							Х	
Northern goshawk ssp. atricapillus	Х	X	Х	Х	Х	Х	Х	х
Prairie falcon							Х	
Sandhill crane							Х	
Long-billed curlew							Х	
Lewis's woodpecker					Х		х	
Grasshopper sparrow							х	
Bobolink							Х	
Mammals								
Fisher	x	Х	Х	Х	Х			
Grizzly bear	X	х	Х	Х	х	х	Х	х
Mountain goat	х	Х		Х	Х	Х		х
Bighorn sheep ssp. canadensis					x	x	Х	x

^a Ecosection codes are defined on page 136.



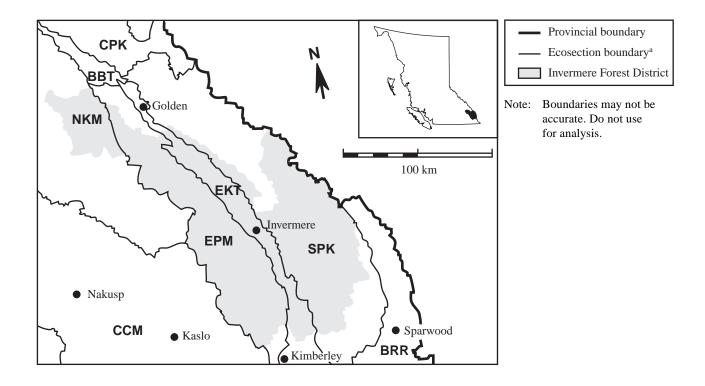
Provincial boundary
Ecosection boundary^a
Cranbrook Forest District

Note: Boundaries may not be accurate. Do not use for analysis.

Nelson Forest Region – Invermere Forest District

	Ecosections ^a				
Common name	EPM	EKT	SPK		
Fish					
Bull trout	X	Х	Χ		
Reptiles					
Rubber boa		Х			
Birds					
American bittern		Х			
Northern goshawk ssp. atricapillus	X	Х	X		
Prairie falcon		X			
Sandhill crane		Х			
Long-billed curlew		X			
Lewis's woodpecker	X	X	X		
Bobolink	X	Х			
Mammals					
Fisher	X				
Grizzly bear	X		X		
Mountain goat	X	Х	X		
Bighorn sheep ssp. canadensis		Х	Χ		

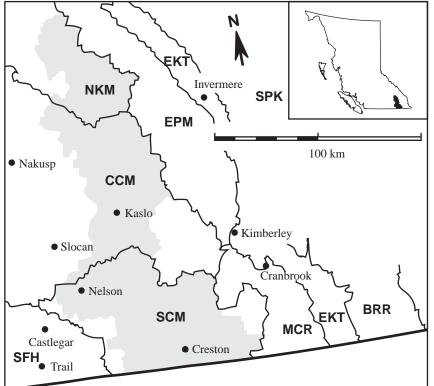
^a Ecosection codes are defined on page 136.



Nelson Forest Region – Kootenay Lake Forest District

	Ecosections ^a					
Common name	ССМ	NKM	SCM			
Fish						
Bull trout	Х	Х	Χ			
Reptiles						
Rubber boa	X		X			
Birds						
Western grebe			X			
American bittern	X		X			
Northern goshawk ssp. atricapillus	X	X	X			
Prairie falcon			X			
Lewis's woodpecker			X			
Bobolink	X		X			
Mammals						
Fisher	X	X	X			
Grizzly bear	X	Х	Χ			
Mountain goat	X	Х	Χ			

^a Ecosection codes are defined on page 136.



Provincial boundary
Ecosection boundary^a
Kootenay Lake Forest District

Note: Boundaries may not be accurate. Do not use for analysis.